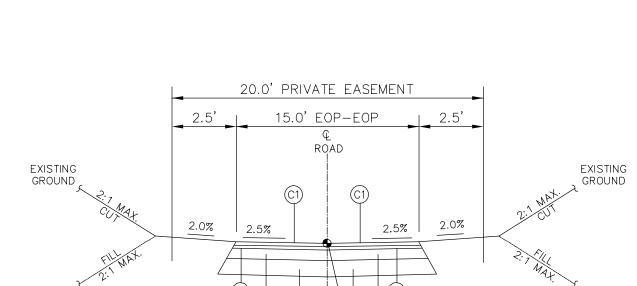


₁2.5'₁ 3.5'₁ 5.0'₁ 4.0'₁ 5.0'₁

-DIP WATER MAIN

(3.5' MIN. COVER)

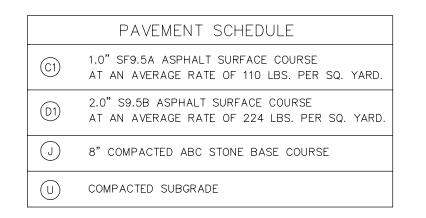
-GRASS



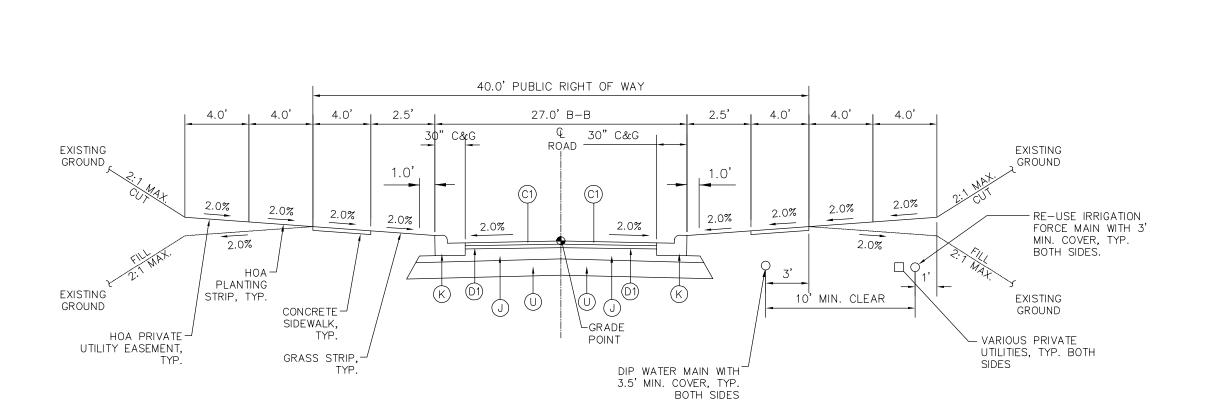
15.0' EOP-EOP PRIVATE ALLEY

NOT TO SCALE

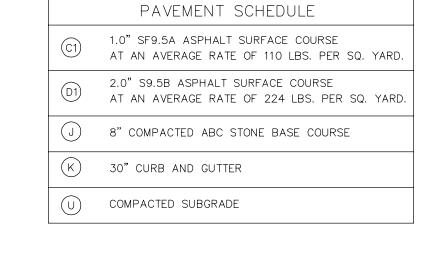
EXISTING GROUND

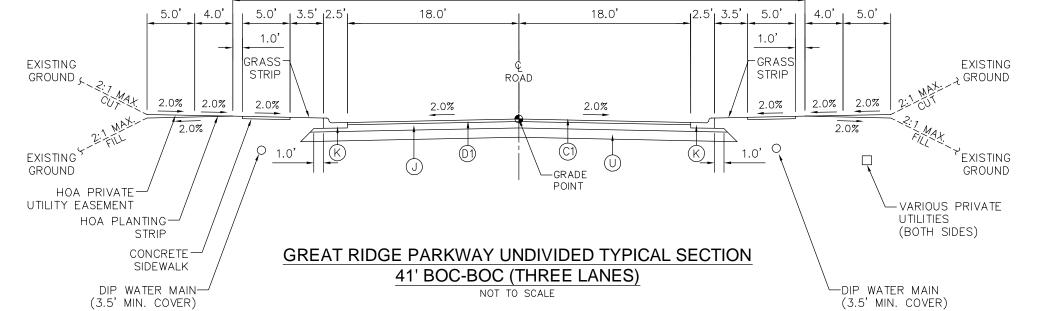


⊋ GROUND 2.5" SF9.5A ASPHALT SURFACE COURSE (C1) (2" MAXIMUM SURFACE COURSE LIFT) AT AN AVERAGE RATE OF 275 LBS. PER SQ. YARD. 3.0" 119.0B ASPHALT INTERMEDIATE COURSE AT AN AVERAGE RATE OF 342 LBS. PER SQ. YARD - VARIOUS PRIVATE (J) 8" COMPACTED ABC STONE BASE COURSE UTILITIES (BOTH SIDES) (K) 30" STANDARD CURB AND GUTTER U COMPACTED SUBGRADE



GROUND





54.0' PUBLIC RIGHT-OF-WAY

GREAT RIDGE PARKWAY UNDIVIDED TYPICAL SECTION

35' BOC-BOC

60.0' PUBLIC RIGHT-OF-WAY

5.0' | 4.0' | 5.0' | 3.5' | 2.5

EXISTING

EXISTING

GROUND

GROUND 5

HOA PRIVATE —

HOA PLANTING-

STRIP

DIP WATER MAIN-

(3.5' MIN. COVER)

CONCRETE-

SIDEWALK

UTILITY EASEMENT

GRASS-

2.5" SF9.5A ASPHALT SURFACE COURSE (2" MAXIMUM SURFACE COURSE LIFT) AT AN AVERAGE RATE OF 275 LBS. PER SQ. YARD		
(D1)	3.0" 119.0B ASPHALT INTERMEDIATE COURSE AT AN AVERAGE RATE OF 342 LBS. PER SQ. YARD.	
J	J 8" COMPACTED ABC STONE BASE COURSE	
(K) 30" STANDARD CURB AND GUTTER		
U	COMPACTED SUBGRADE	

PAVEMENT SCHEDULE

PAVEMENT SCHEDULE



)
1	PRELIMINARY REVIEW BY CLIENT		2012.08.31
REV.NO.		DESCRIPTIONS	DATE
		REVISIONS	<u> </u>







Raleigh, North Carolina 27606 Phone: (919)233-8091, Fax: (919)233-8031

www.mckimcreed.com



BRIAR CHAPEL GREAT RIDGE PARKWAY EXTENSION CHATHAM COUNTY, NORTH CAROLINA

ROADWAY TYPICAL SECTIONS	

MCE PROJ. #

DRAWN

DESIGNED

CHECKED

PROJ. MGR.

GUST 31, 2012	SCALE	M&C FILE NUMBER
02735-0080		D2.X
GCA	HORIZONTAL:	DRAWING NUMBER
GCA	N/A	
CHS	VERTICAL:	D2.2
CHS	N/A	

STATUS: REVISION FOR PERMIT ONLY