FOR ILLUSTRATIVE PURPOSES ONLY PHASE 4 - SECTIONS 2 & 3 REPLATTING **EXISTING CONFIGURATIONS** (AS RECORDED)

--- NOT FOR RECORDATION --

THIS MAP DOES NOT MEET ALL THE REQUIREMENTS AS SET FORTH IN N.C.G.S. 47-30 AS AMENDED AND IS NOT

AREA D: AREA A:

AREA B:

AREA: 1.59 ACRES

LOTS: 6 LOTS

AREA: 1.72 ACRES AREA: 0.64 ACRES LOTS: 7

LOTS: 6

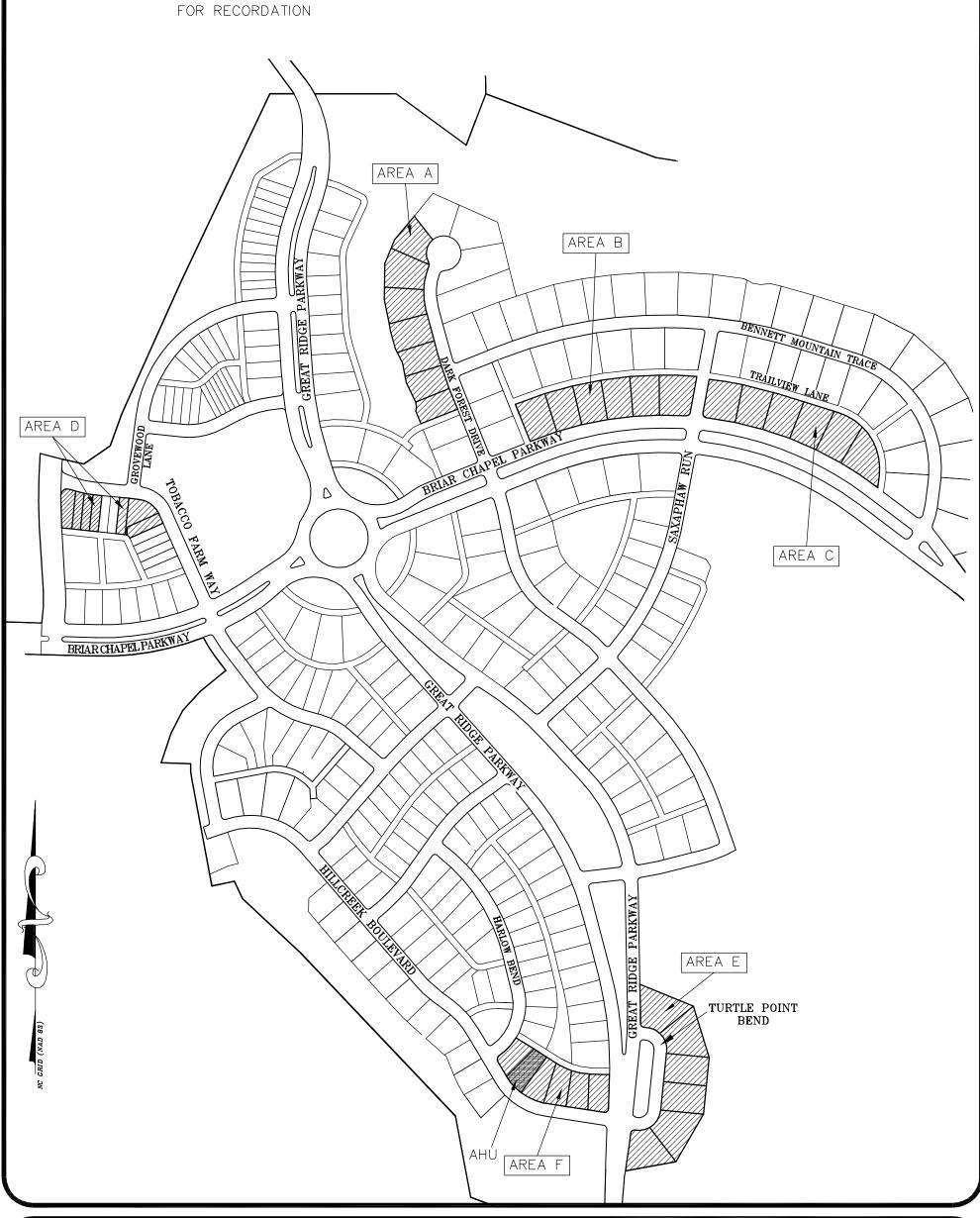
AREA E:

AREA: 1.86 ACRES

LOTS: 6 LOTS

AREA C: AREA F:

AREA: 1.69 ACRES AREA: 1.01 ACRES LOTS: 6 LOTS: 6 (1 AHU)



PROJECT NO. NEW-09004 NEW09004-Q1 1"=300' 4-29-2010

BRIAR CHAPEL PHASE 4 - SECTIONS 2 & 3 REPLATTING EXHIBIT



ENGINEERS/PLANNERS/SURVEYORS RESEARCH TRIANGLE PARK, NC P.O. BOX 14005 ZIP 27709-4005

FOR ILLUSTRATIVE PURPOSES ONLY PHASE 4 - SECTIONS 2 & 3 REPLATTING PROPOSED CONFIGURATIONS

--- NOT FOR RECORDATION ----

THIS MAP DOES NOT MEET ALL THE REQUIREMENTS AS SET FORTH IN N.C.G.S. 47-30 AS AMENDED AND IS NOT FOR RECORDATION

AREA A: AREA: 1.72 ACRES LOTS: 10

NET GAIN: 3 LOTS

AREA B:

AREA: 1.59 ACRES LOTS: 8 LOTS NET GAIN: 2 LOTS

AREA C:

AREA D:

AREA: 0.64 ACRES

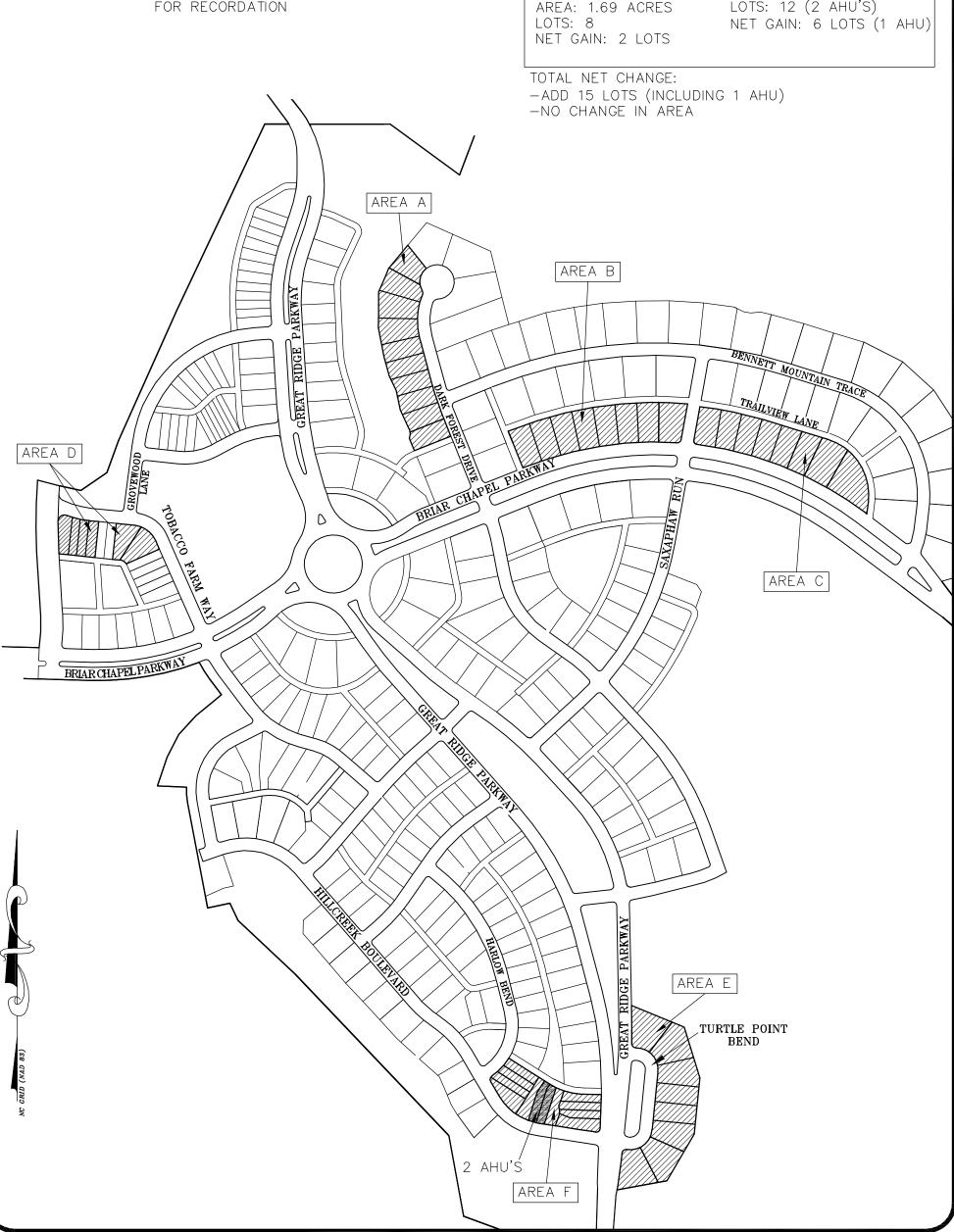
LOTS: 6

AREA E:

AREA: 1.86 ACRES LOTS: 8 LOTS NET GAIN: 2 LOTS

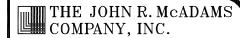
AREA F:

AREA: 1.01 ACRES LOTS: 12 (2 AHU'S)



-		
McADAMS	PROJECT NO. NEW-0900)4
	FILENAME: NEW09004-	-Q1
	SCALE: 1"=300'	
	DATE: 4-29-2010)

BRIAR CHAPEL PHASE 4 - SECTIONS 2 & 3 REPLATTING EXHIBIT



ENGINEERS/PLANNERS/SURVEYORS RESEARCH TRIANGLE PARK, NC P.O. BOX 14005 ZIP 27709-4005 (919) 361-5000